How do location, climate, and natural resources influence Europe and its people?

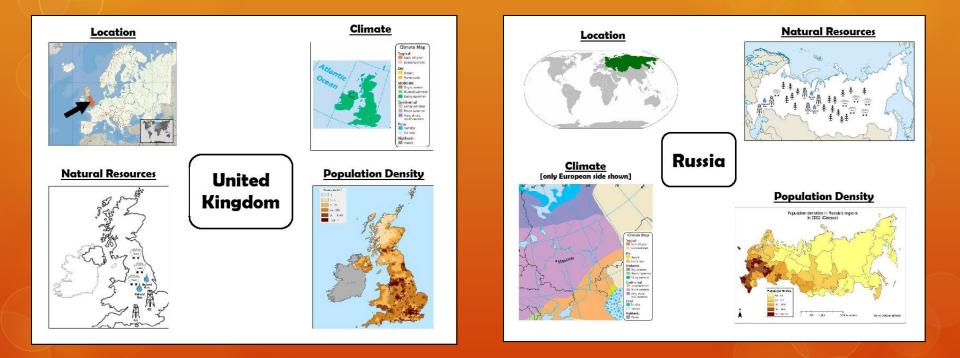
Standards:

SS6G10a. Compare how the location, climate, and natural resources of the United Kingdom and Russia affect where people live and how they trade.

SS6G10b. Compare how the location, climate, and natural resources of Germany and Italy affect where people live and how they trade. There are many factors that impact where people live and how they trade.

We are going to look at a few of these factors for four European countries.

Compare the location, climate, and natural resources of the United Kingdom and Russia.



Use your notes handout to record important information.

Impact of Location, Climate, and Natural Resources on the People of Europe Name		Date	Pe
United Kingdom			
1. The United Kingdom consists of:			
2. Describe the impact of location on the United Kingdon	n:		
3. Describe the United Kingdom's climate.			
4. List the main natural resources of the United Kingdom			
5. Describe where most people live in the United Kingdo	m and explair	n why	
Russia			
6. Describe the impact of location on Russia.			
7. Describe Russia's climate.			
7. Describe Russia's climate 8. Identify some of Russia's major natural resources:			
8. Identify some of Russia's major natural resources:			
 8. Identify some of Russia's major natural resources: 9. Describe Russia's challenges with natural resources 			
 8. Identify some of Russia's major natural resources:	ain why		
 8. Identify some of Russia's major natural resources:	ain why		
 8. Identify some of Russia's major natural resources:	ain why		

Italy

15. Describe the impact of location on Italy.

16. Describe Italy's climate.

17. Describe Italy's natural resources.

18. Describe where most people live in Italy and explain why.



What are the advantages and disadvantages of Russia's location?

• The Gulf Stream does not affect Russia; therefore, due to its location, Russia's climate is severe in many areas.

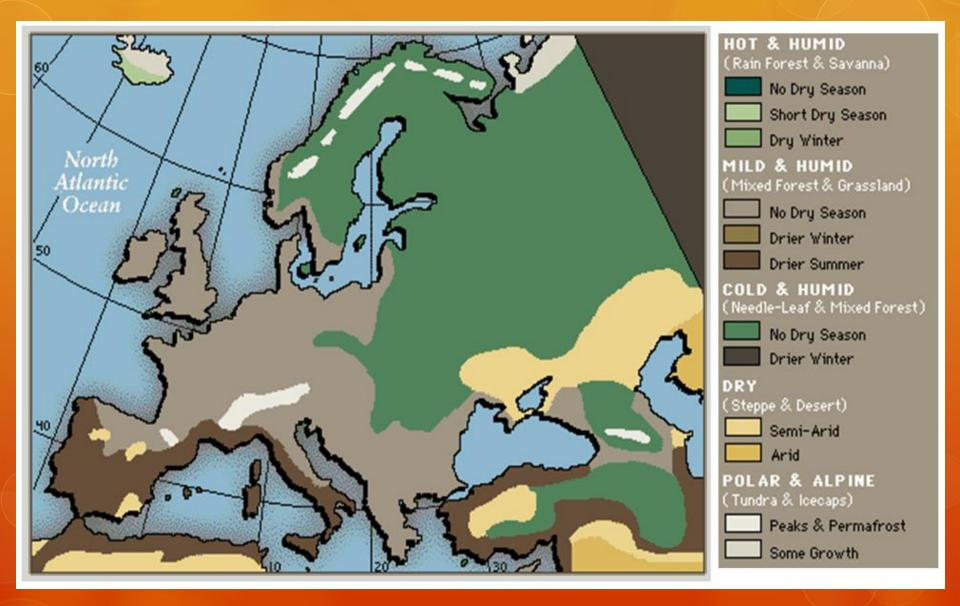
• In some areas it is so cold that the soil is permanently frozen which hinders farming and economic development.

 Russia is unfavorably located in relation to major sea lanes of the world which further inhibits trade. Russia's Location





Russia's climate is very cold because it is located near the Arctic Ocean.
Russia does not get a lot of rainfall.
Only about 10% of Russia's total land is suitable for agriculture.



Russia's Climate



Permafrost is a thick layer of soil that remains frozen. The map above shows the extent of permafrost in Russia.

Russia's Natural Resources



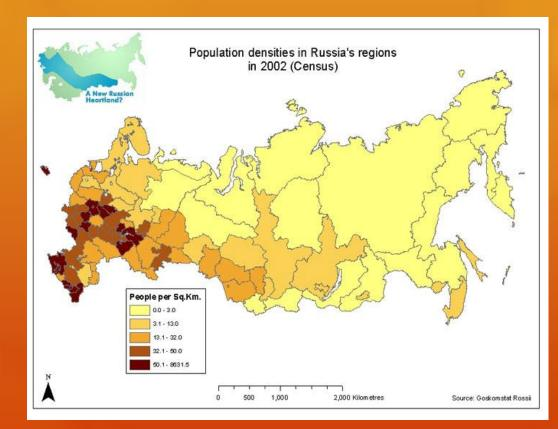
The Challenges of Russia's Natural Resources

 Russia is rich in mineral resources, with huge deposits of coal, oil, and natural gas, as well as massive forests.
 So, what's the problem?

- It is difficult and expensive to harvest and transport these resources because of the harsh climate and remote locations.
- O The lack of access to natural resources due to climate, terrain, and distance hinders trade.
- O Russia's mining, manufacturing, and fishing industries are fueled by the country's natural resources.

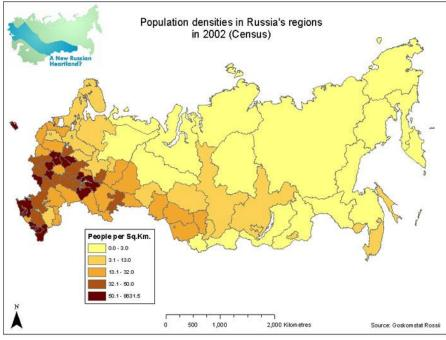
O Many goods are transported by railroad because rivers and major ports are blocked by ice in the winter.

Where do most people live in Russia?



Why?





 Most citizens live in western Russia on the European Plain
 Russia's major cities, farms, grazing land for livestock, and the country's warmest temperatures are located in western Russia.

Distributed Summarizing:

Use your graphic organizer to summarize the location, climate, natural resources, and population distribution of Russia. Complete the question at the end.

